

Water Quality Services - CyanoAlert and Copernicus Inland Water Services

Kerstin Stelzer

Brockmann Consult

Water Quality Services

- Water related satellite products are available from different services and with different purposes
- Water related parameters
 - Water quality (eutrophication/algal blooms, turbidity, sediment load)
 - Water temperature
 - Water quantity
 - Water level
- Tools are available to ease the use of data and translate data into information
- EU funded Copernicus Services freely available for users
 - o Satellite data & derived products
 - Visualisation tools
- User tailored Services
 - Dedicated (user tailored) tools & analyses
 - Alert services
 - Higher level products

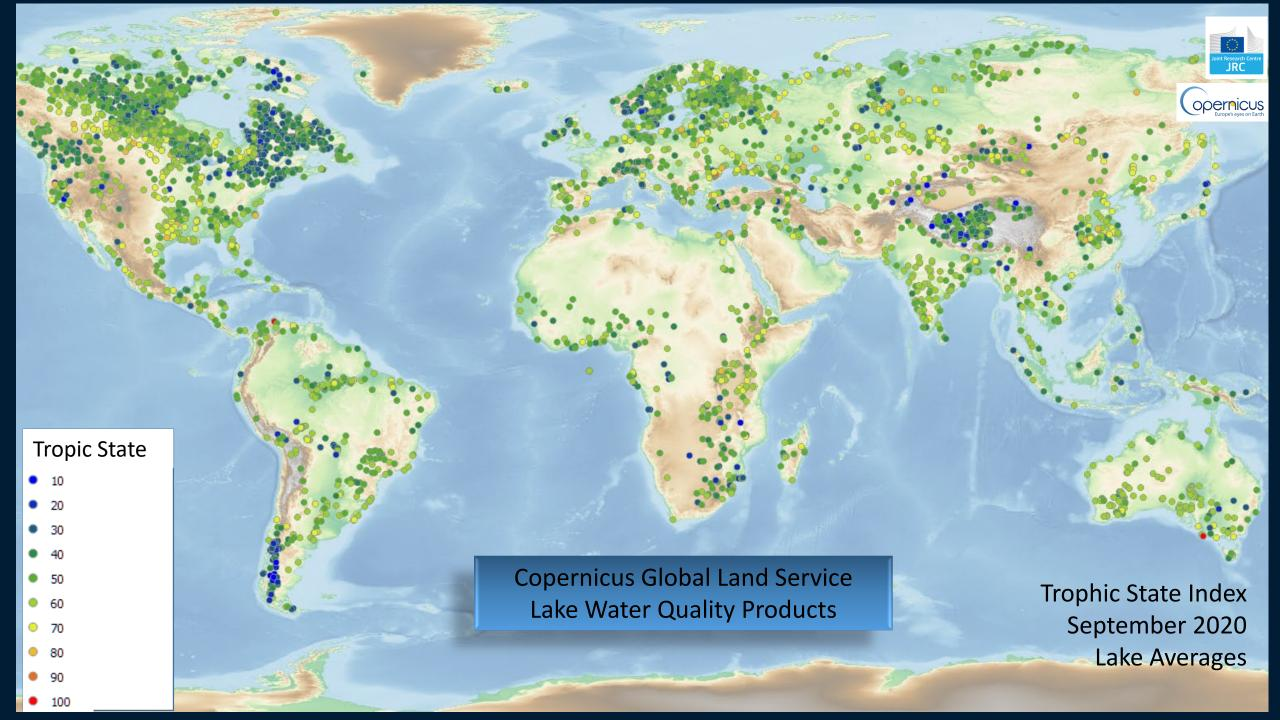


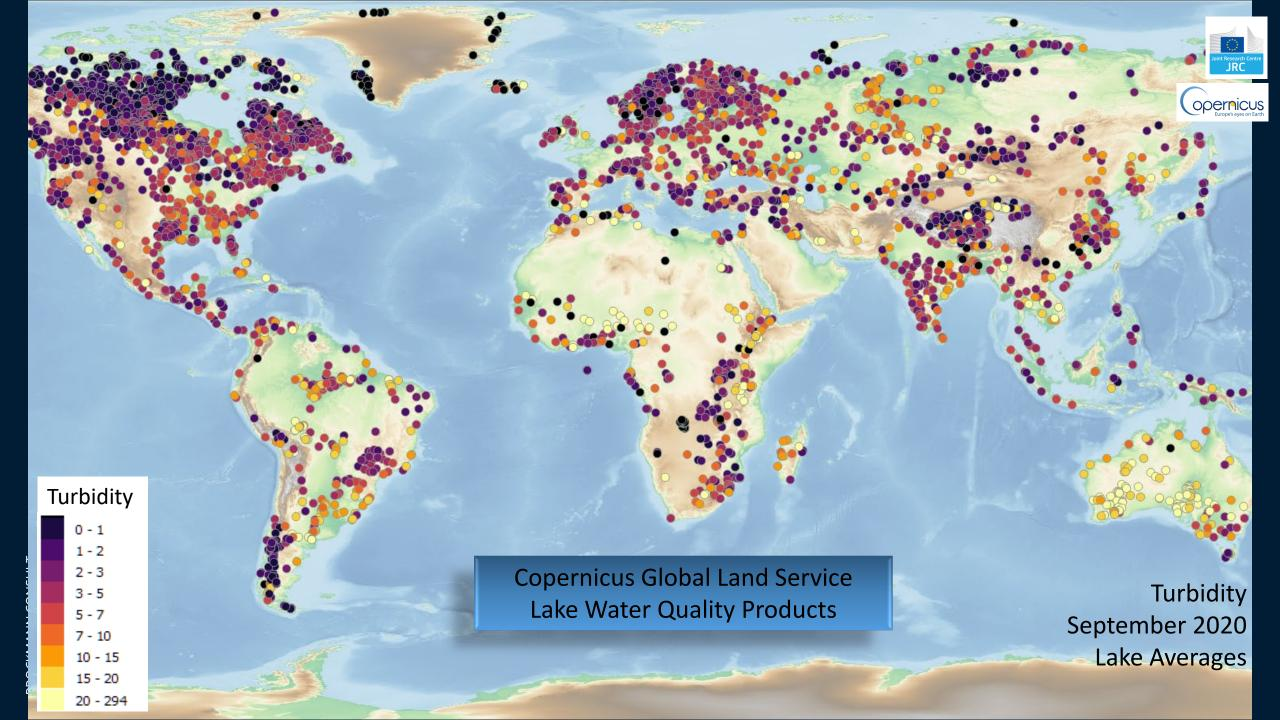








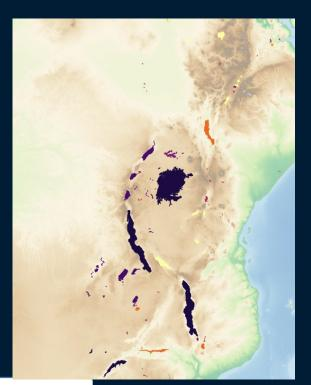


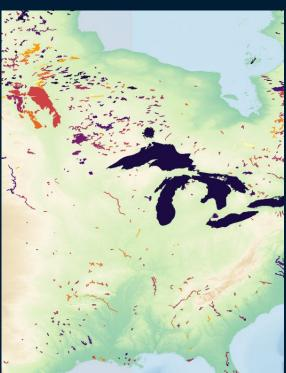


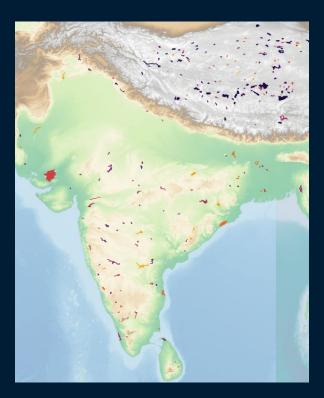


Copernicus Global Land Inland Waters











Turbidity


15 - 20 20 - 294 **Copernicus Global Land Service Lake Water Quality Products**


Turbidity September 2020 Lake Averages


Copernicus Global Land Inland Waters















Turbidity

10

0.03

Copernicus Global Land Service Lake Water Quality Products Turbidity September 2020

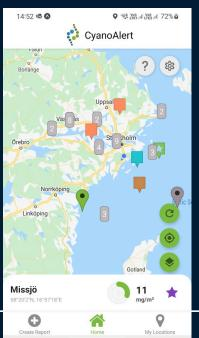
User tailored services

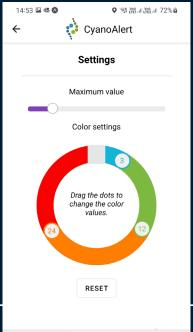
Interactive Data Viewer

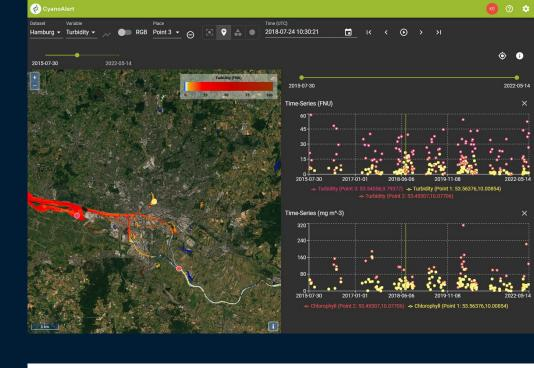
• Interactive, customisable Dashboards

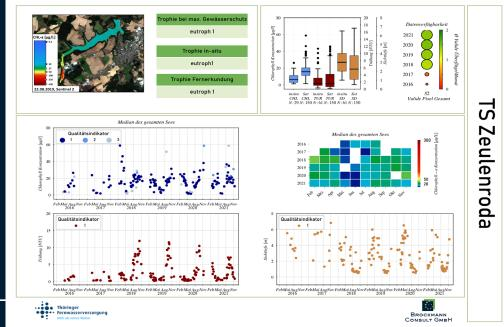
Factsheets

Mobile App









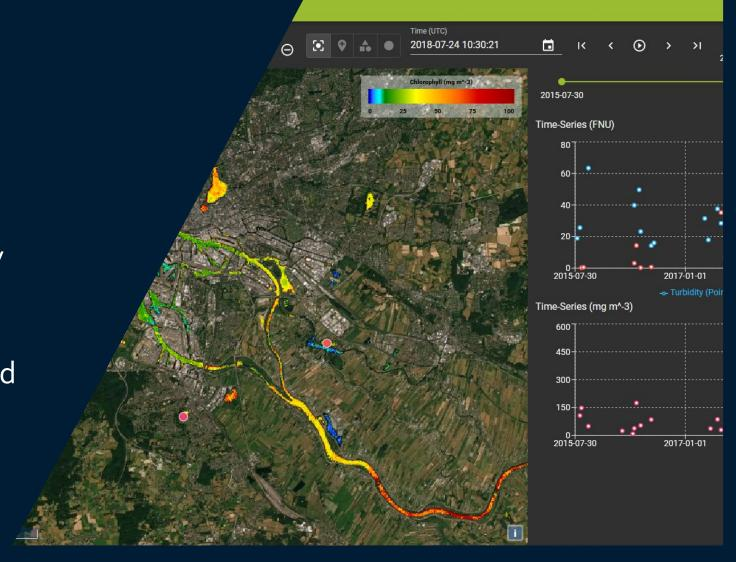


Data Viewer

Visualisation of satellite-derived parameters in maps

Spatial distribution of water quality parameters

• Temporal dynamics for user-defined positions and regions



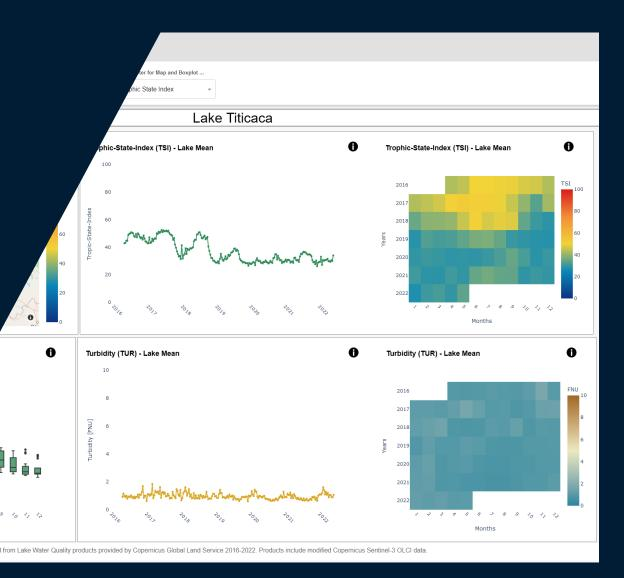




Dashboards

- User-defined graphs
- Interactive selection of water body, time period, and parameters

 Graphs represent spatial and temporal evolution of water quality parameters





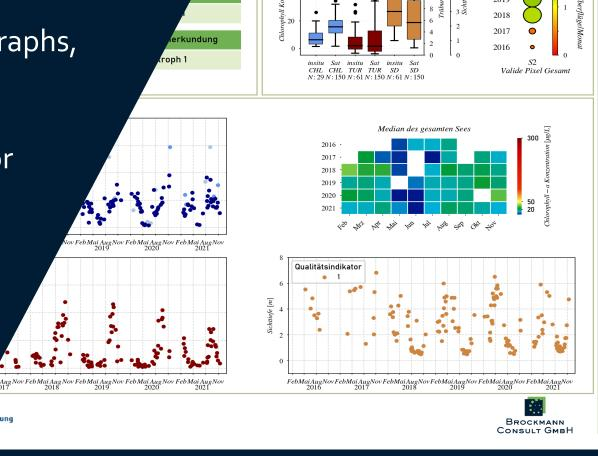


Factsheets

 Characterisation of water bodies by graphs, maps and figures

 Factsheets provide the information for water bodies at a glance

• Individually designed according to customers' requirements

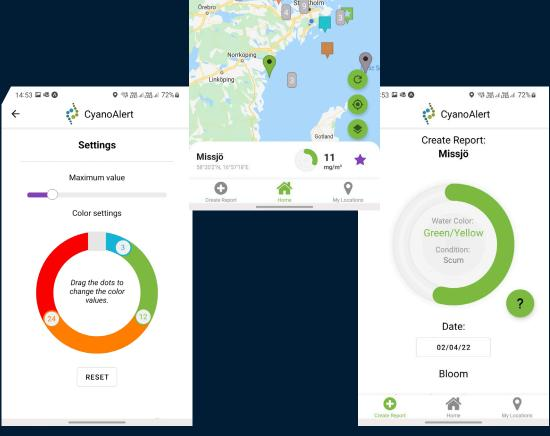






Mobile App

- Observe your water body of interest in near real time (1 day after acquisition)
- See changes compared to period before
- Report water color and blooming alerts of your lake of interest



14:52 ₺ 🐼

Q 34 LTE1.11 LTE2.11 72%

CyanoAlert





User needs and engagement

Copernicus Services

- User forum for discussion of requirements and decision which products to be included in free services
- Service desks for supporting data download and applications
- Documentation about products and product quality

CyanoAlert Services

- Direct user interaction and tailoring of services: which parameters show best the water quality of your water bodies?
- Users' specification: when to raise a flag that your water is running out of good quality
- What do you need to include the information directly into your daily work?



Messages

- Copernicus Core and Downstream Services provides operational products
 - at global scale
 - well documented and validated
 - in free and open access
 - long-term commitment ensured by the Copernicus programme
- **Translation** and integration of EO parameters needed for **SDG** indicators
- Combination of different data sources (EO sensors, EO and in-situ) provide most valuable products **for reporting**
- Copernicus Services are free of charge (Core Services)
- User tailored products (e.g. CyanoAlert) are provided under contract (Downstream services)

