

INTRODUCTION TO EARTH OBSERVATIONS FOR WATER MONITORING

Emily Smail, Ph.D. Executive Director, GEO Blue Planet NOAA/NESDIS/STAR/SOCD UMD/ESSIC/CISESS

March 20, 2023 UN Water Conference Side Event

What can you are Earth Observations?

Earth observations are data and information collected about our planet, whether atmospheric, oceanic or terrestrial.

This includes space-based or remotelysensed data, as well as ground-based or *in situ* data.








Satellite Remote Sensing





Satellite Remote Sensing

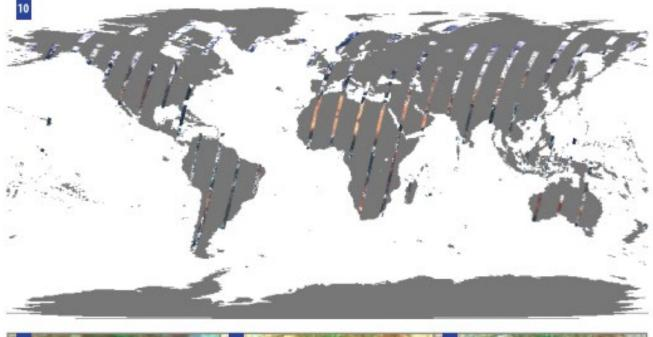




October 22, 2016 true colour image of the Earth from the OLCI instrument onboard ESA's Sentinel-3 satellite. Data supplied from Sentinel-3 OLCI is generated at a 300 m resolution.



Satellite Remote Sensing





October 22, 2016 true 10 color image of the Earth from the Landsat 7 and 8 satellites. Spectral data supplied from Land 7 and 8 is generated at a 30 m resolution.

Red/green/blue images 11 of Lake Victoria's Winam Gulf at 750 m resolution (S-NPP VIIRS – January 12, 2017).

12

13

300 m resolution, Sentinel-3 OLCI – January 11, 2017).

10–60 m resolution (Sentinel-2 MSI – January 12, 2017).




In situ Earth observations



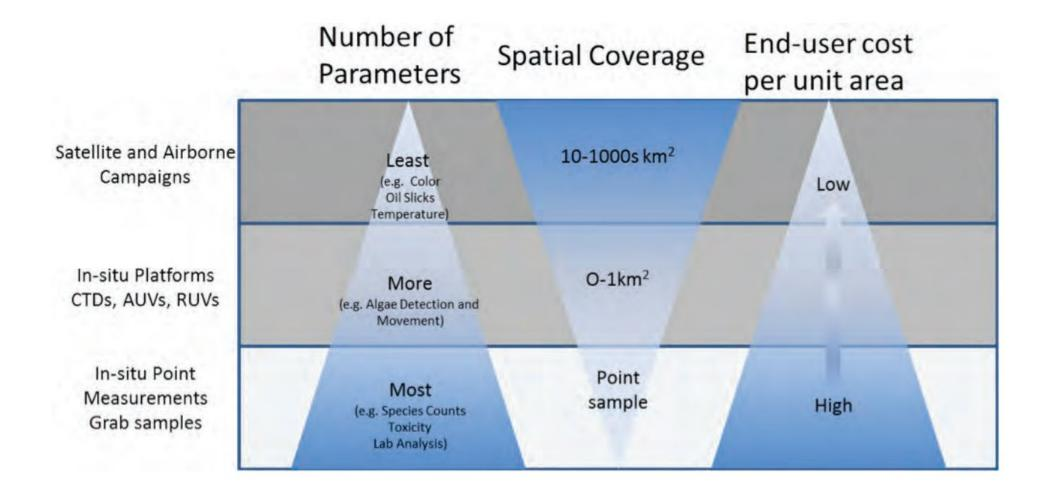


In situ Earth observations





Comparison of Monitoring Approaches





Water and Earth Observations

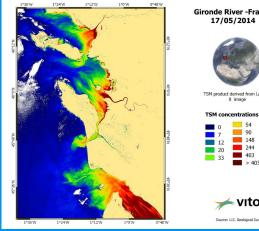
- Precipitation
- Evapotranspiration
- Soil Moisture
- Groundwater
- Vegetation


- Vegetation Cover
- Level and Extent of Surface Water
- Snow Cover
- Temperature
- Water Quality



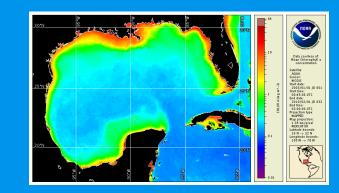
Example: Water Quality Products

Turbidity, suspended solid

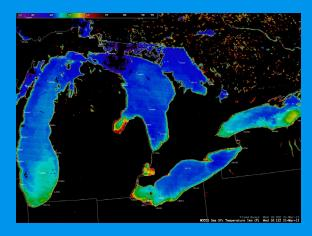




Chlorophyll-a, CDOM

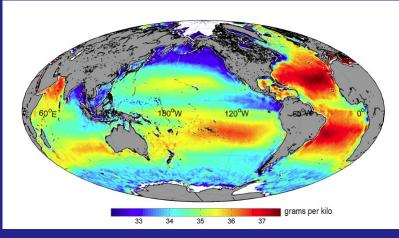


Surface Temperature



Macro-debris





Salinity


Slicks



What you will see today

Examples of monitoring tools for water monitoring

- Flood forecasting
- Water-related pathogens
- Water quality
- Freshwater ecosystems







THANK YOU!